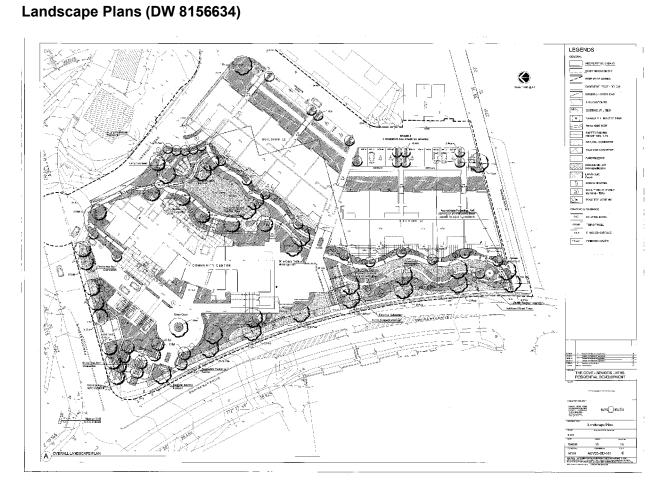
### **DEVELOPMENT APPLICATION NO. 37972/2009**

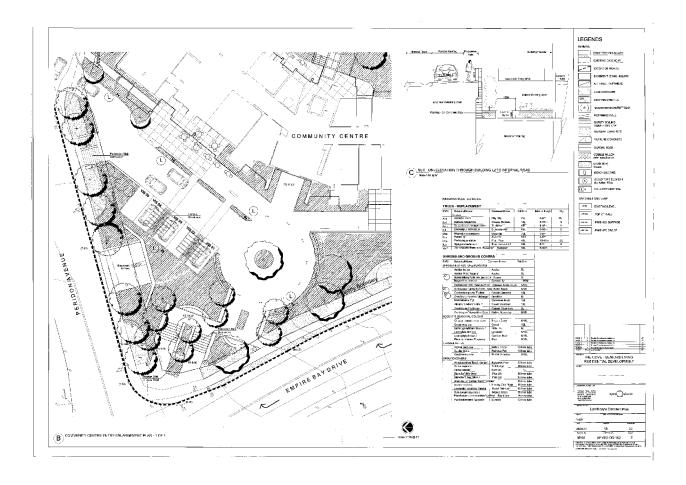
## **Attachments**

### Attachment 1:

**Architectural Plans (DW 8069283)** 

# Attachment 2:





### Attachment 3.

Figure 1: Architect's elevations of proposed development



Figure 2: Architect's streetscape view of proposal, corner Peridon Avenue and Empire Bay Drive.



Figure 3: Existing Streetscape - Empire Bay Drive



Figure 4 - Aerial Photograph showing location of subject site

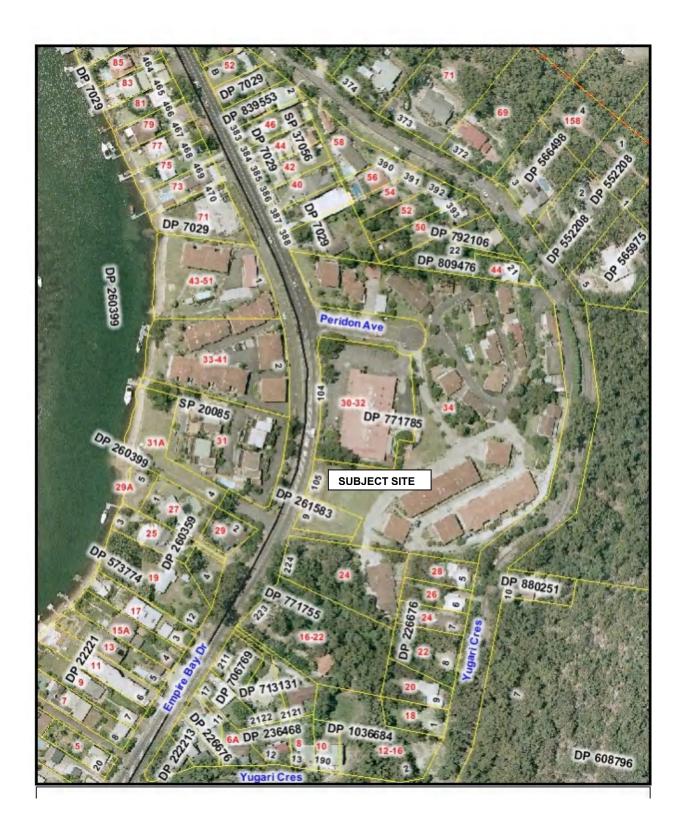


Figure 5: Gosford Planning Scheme Ordinance - Zoning Map

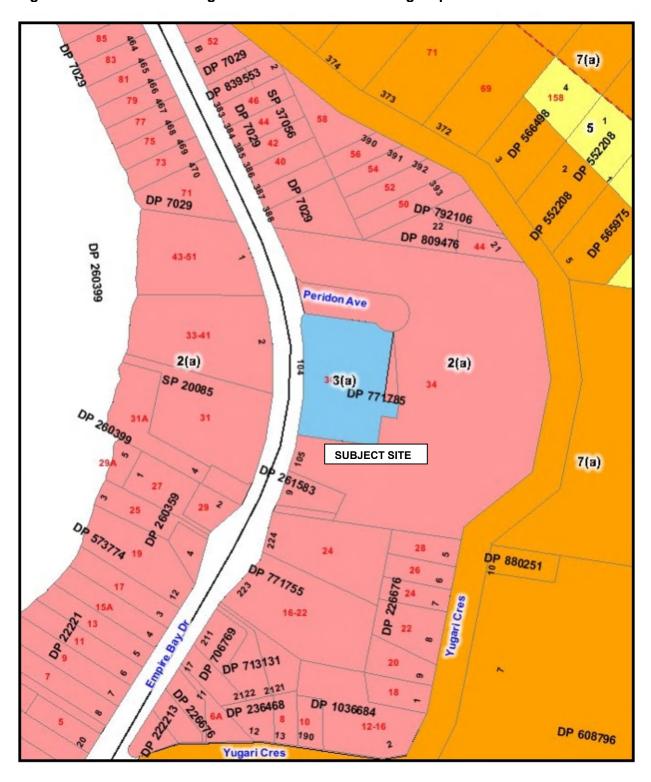


Figure 6: Draft LEP - Zoning Map

